

(Bill No. 130636)

# AN ORDINANCE

Amending Title 14 of The Philadelphia Code, entitled "Zoning and Planning," by amending Section 14-503 to change the geographic boundaries of the North Delaware Avenue Neighborhood Commercial Area (/NCA) Overlay District and by amending Section 14-802 to repeal the special parking controls for the Delaware River Waterfront, all under certain terms and conditions.

THE COUNCIL OF THE CITY OF PHILADELPHIA HEREBY ORDAINS:

SECTION 1. Title 14 of The Philadelphia Code is hereby further amended to read as follows:

# Key:

Where an illustration has a horizontal line striking through through the center and is then followed by a new illustration, the horizontal line denotes deletion of the illustration and the immediately following illustration is a replacement therefor.

# CHAPTER 14-500. OVERLAY ZONING DISTRICTS

\* \* \*

# § 14-503. /NCA, Neighborhood Commercial Area Overlay.

\* \* \*

### (8) North Delaware Avenue.

(a) Applicability.

The requirements of this North Delaware Avenue /NCA Overlay district apply to the area bounded by Spring Garden Street, the Delaware River, Lehigh Avenue, Frankford Avenue, Girard Avenue, and 5th Street, *except the district shall exclude the area bounded by Laurel Street, Frankford Avenue, and the east side of* 

BILL NO. 130636 continued

Certified Copy

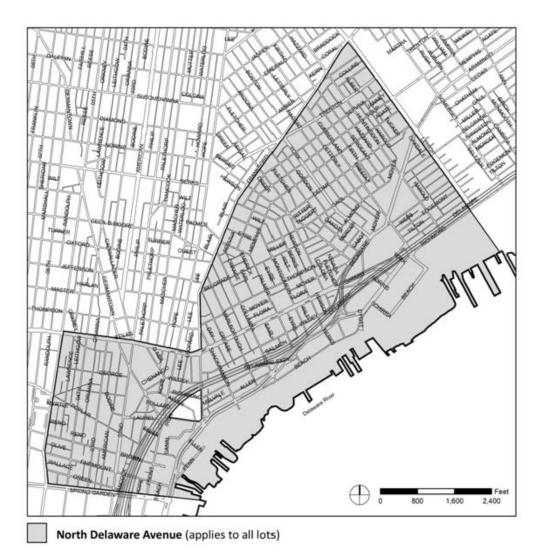
*I-95*, as shown on the following North Delaware Avenue map for illustrative purposes only.



North Delaware Avenue (applies to all lots)

#### BILL NO. 130636 continued

### **Certified Copy**



### \* **CHAPTER 14-800. PARKING AND LOADING**

\*

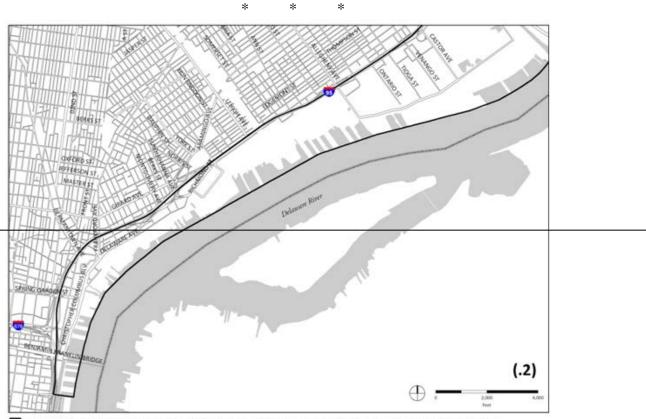
### § 14-802. Motor Vehicle Parking Ratios.

(7) Regulations Applicable to Specific Areas. The following additional parking regulations are applicable to specific areas of the City. When the regulations of Chapter 14-800 (Parking and Loading) are inconsistent with the requirements of this §14-802(7) (Regulations Applicable to Specific Areas), the requirements of this § 14-802(7) shall control.

#### BILL NO. 130636 continued

#### **Certified Copy**

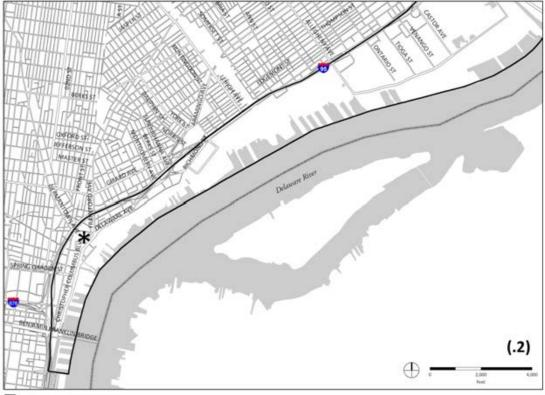
(c) Delaware River Waterfront. Parking for sit-down restaurants and nightclubs and private clubs on a commercially-zoned lot within the area bounded by Rhawn street, the Delaware River, the Philadelphia Naval Base and the Delaware Expressway (I-95) excluding the area bounded by the north side of Market street extended, the pierhead line of the Delaware River, the south side of South street extended and the easterly side of Christopher Columbus Boulevard (otherwise known as Penn's Landing), *and further excluding the area bounded by Laurel Street, Frankford Avenue, and the east side of I-95*, as shown on the following map for illustrative purposes only, shall meet the following standards, notwithstanding any other parking requirements set forth in this Chapter 14-800 or elsewhere in this Zoning Code.



#### Delaware River Waterfront Parking for "Sit-Down Restaurants and "Nightclubs and Private Clubs" (Only applies to commercially-zoned lots)

#### BILL NO. 130636 continued

### **Certified Copy**



Delaware River Waterfront Parking for "Sit-Down Restaurants and "Nightclubs and Private Clubs" (Only applies to commercially-zoned lots) \* excluding the area bounded by Laurel Street, Frankford Avenue and the east side of I-95.

\* \* \*

SECTION 2. This Ordinance shall become effective immediately.

#### Explanation:

[Brackets] indicate matter deleted. *Italics* indicate new matter added.

BILL NO. 130636 continued

**Certified Copy** 

CERTIFICATION: This is a true and correct copy of the original Bill, Passed by the City Council on December 12, 2013. The Bill was Signed by the Mayor on January 8, 2014.

Michael A. Decker

Michael A. Decker Chief Clerk of the City Council