City of Philadelphia



(Bill No. 210468)

AN ORDINANCE

To amend the Philadelphia Zoning Maps by changing the zoning designations of certain areas of land located within an area bounded by Thompson Street (extended), 6th Street, Girard Avenue, Percy Street, Harper Street, and 13th Street and to amend Title 14 of The Philadelphia Code, entitled "Zoning and Planning," by revising certain provisions of Chapter 14-500, entitled "Overlay Zoning Districts," by creating the "/GAO, Girard Avenue Overlay District," all under certain terms and conditions.

THE COUNCIL OF THE CITY OF PHILADELPHIA HEREBY ORDAINS:

SECTION 1. Pursuant to Section 14-106 of The Philadelphia Code, The Philadelphia Zoning Maps are hereby amended by changing the zoning designations of certain areas of land within an area bounded by Thompson Street (extended), 6th Street, Girard Avenue, Percy Street, Harper Street, and 13th Street from the existing zoning designations indicated on Maps "A1" through "A3," set forth below, to the zoning designations indicated on Maps "B1" through "B3," set forth below.

SECTION 2. Title 14 of The Philadelphia Code is hereby amended to read as follows:

TITLE 14. ZONING AND PLANNING

* *. *

CHAPTER 14-500. OVERLAY ZONING DISTRICTS

* * *

§ 14-529. /GAO, Girard Avenue Overlay District.

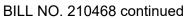
(1) Applicability.

The Girard Avenue Overlay District shall consist of all lots with street frontage of Girard Avenue, between Broad Street and 2nd Street.

(2) Height Regulation.

All structures shall be subject to a height limit of thirty-eight (38) feet.

SECTION 3. This Ordinance shall become effective immediately.

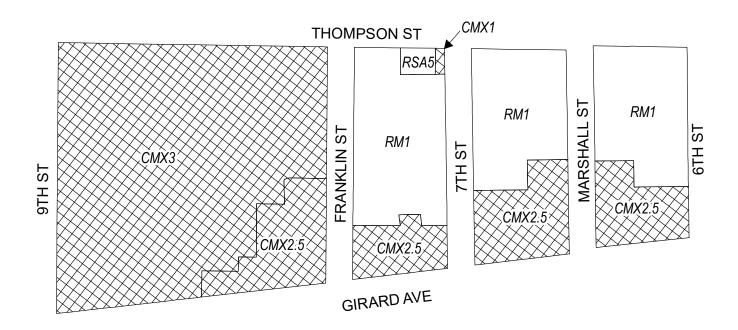


City of Philadelphia

ed

Certified Copy

Map A1 Existing Zoning



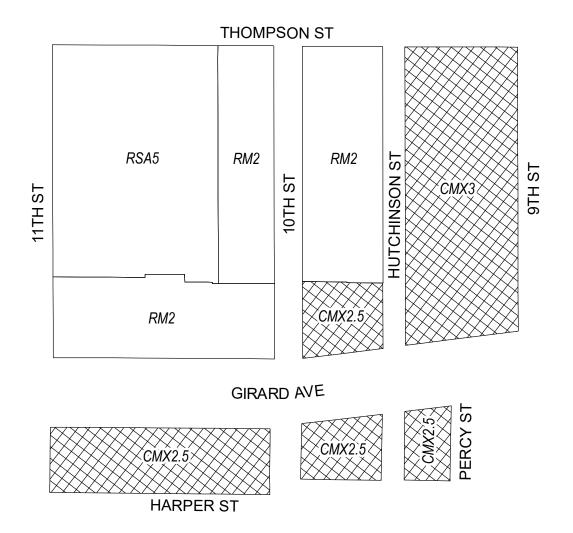
Zoning Districts

CMX-1/CMX-2.5/CMX-3, Commercial Mixed-Use

RM-1, Residential Multi-Family; RSA-5, Residential Single-Family Attached

Ν

City of Philadelphia BILL NO. 210468 continued Map A2 Existing Zoning



Zoning Districts

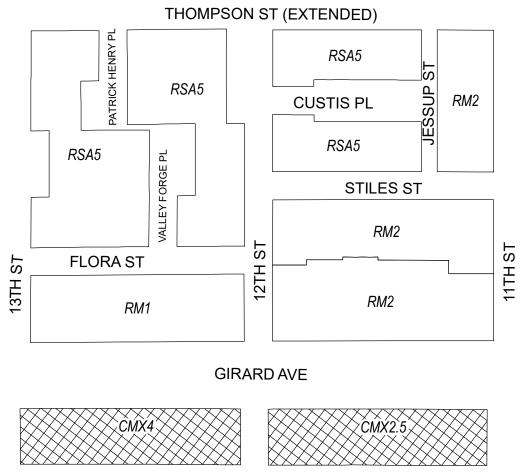
CMX-2.5/CMX-3, Commercial Mixed-Use

RM-2, Residential Multi-Family; RSA-5, Residential Single-Family Attached

City of Philadelphia

Ν

City of Philadelphia BILL NO. 210468 continued Map A3 Existing Zoning



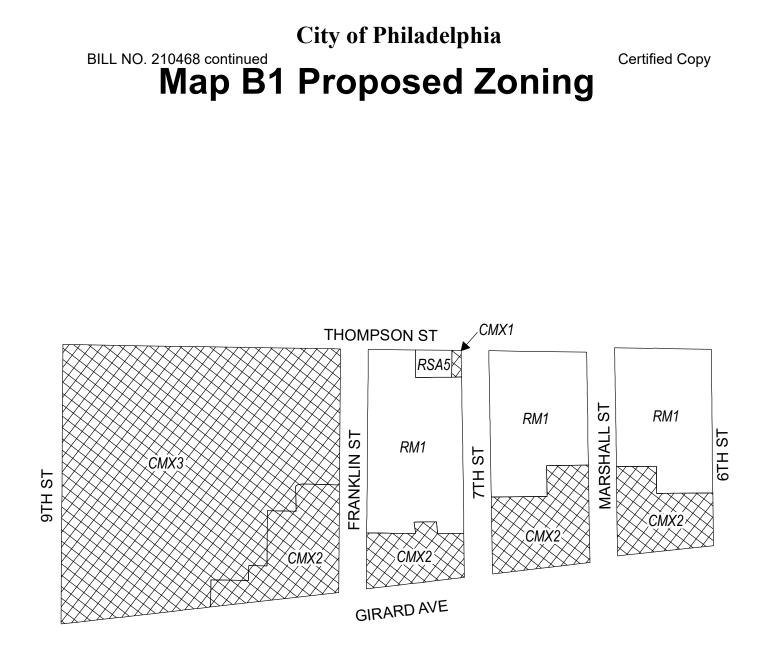
HARPER ST

Zoning Districts

CMX-2.5/CMX-4, Commercial Mixed-Use

RM-1/RM-2, Residential Multi-Family; RSA-5, Residential Single-Family Attached

City of Philadelphia



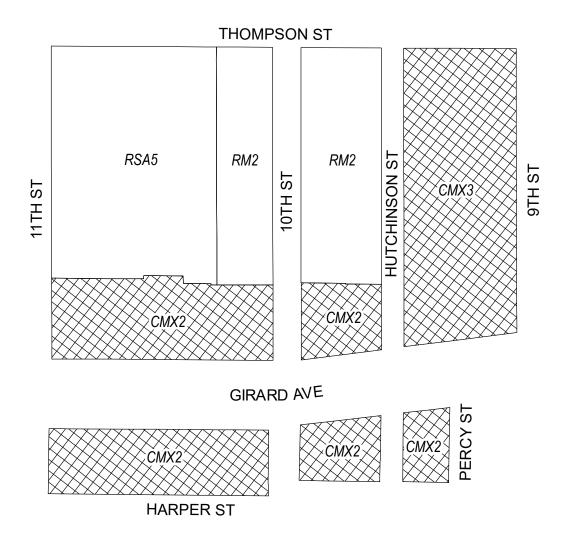
Zoning Districts

CMX-1/CMX-2/CMX-3, Commercial Mixed-Use

RM-1, Residential Multi-Family; RSA-5, Residential Single-Family Attached

N

City of Philadelphia BILL NO. 210468 continued Map B2 Proposed Zoning Certified Copy



Zoning Districts

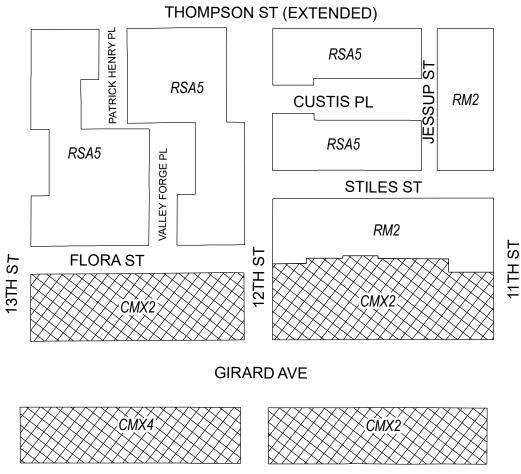
CMX-2/CMX-3, Commercial Mixed-Use

RM-2, Residential Multi-Family; RSA-5, Residential Single-Family Attached

City of Philadelphia

Ν

City of Philadelphia BILL NO. 210468 continued BILL NO. 210468 continued Certified Copy



HARPER ST

Zoning Districts

CMX-2/CMX-4, Commercial Mixed-Use

RM-2, Residential Multi-Family; RSA-5, Residential Single-Family Attached

City of Philadelphia

Ν

City of Philadelphia

BILL NO. 210468 continued

Certified Copy

CERTIFICATION: This is a true and correct copy of the original Bill, Passed by the City Council on June 24, 2021. The Bill was Signed by the Mayor on September 8, 2021.

Muchael A. Decker

Michael A. Decker Chief Clerk of the City Council